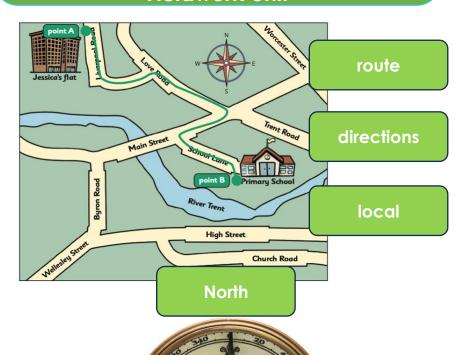
Vocabulary	
Key Word	Definition
aerial	from the air
cardinal points	points on a compass
compass	shows you north, south, east, west
data	information you gather
directions	how to get somewhere
investigation	find out new things
local	near to me
observation	look closely
pictogram	pictures to show how much of something there is
Route	the way to get from one place to another
symbols	pictures that show information
tally	amount of something, counted in fives

Knowledge Organiser Our Local Park Fieldwork Unit



Key Questions

Where is our local park and how do people get there?

How can we collect data about the key features of our local park?

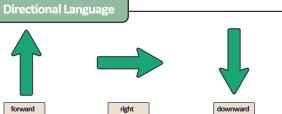
How can we present data about our local park's facilities?

left

West

South

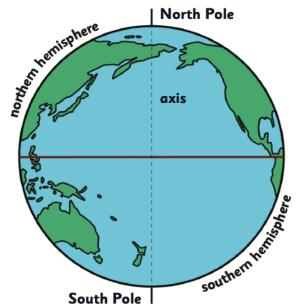
East



Vocabulary	
Key Word	Definition
atlas	map of the world
capital	the major city in a country
city	a large town
continent	main parts of land in the world
country	a place with its own rules and culture
equator	imaginary line around the middle of the Earth
landmark	important feature of a place
location	where something is
village	smaller than a town
vegetation	plants found all together in one place
temperate	cooler temperature
town	a built up area

Knowledge Organiser My local area and Tulum, Mexico





Key Questions

Can I use atlases and globes to discover the continents and oceans of the world?

What is the effect of the equator and the poles on the climate across the world?

What are the countries, capital cities and surrounding seas of the UK?

- Where is my local area and what are the key human and physical features?
- Can I create a map of my school using key map features?
- Can I create a map of my local area using aerial photographs?
- Where is Mexico?
- How do the physical features of Tulum compare to my local area?
- How do the human features of Tulum compare to my local area?
- What are the similarities and differences between my local area and Tulum, Mexico?'